# FOUND AN EXPLOSIVE?

### **EXPLOSIVES CHART**



CONTACT THE MRCC: VHF 16 / 67, PHONE 0032 (0)59 /70 11 00 MENTION POSITION, MEASUREMENTS & TYPE (SEE CHART)

TAKE PICTURES IF POSSIBLE AND MAIL TO mrcc@mrcc.be

ON BOARD?

KEEP AWAY FROM HEAT AND VIBRATIONS, AVOID MOVEMENT, COVER UP AND SAIL TO 4000 M OFF THE COAST

### **NOT ON BOARD?**

PUT OVERBOARD (SHALLOW WATER) AND BEACON!

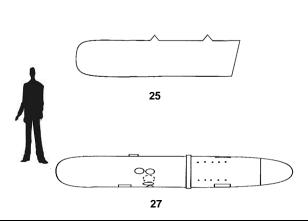
COAST: 4000 M - PIPELINES: 2000 M

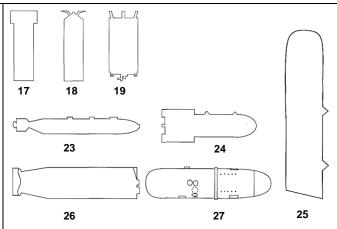
**CABLES, SOUNDING MASTS, WRECKS: 1000 M** 

BUOYS: 200 M

SEE ALSO NOTICES TO MARINERS NR 1

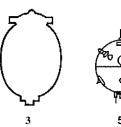
### SEA MINES GROUND (measurements ± between 1m20 and 2m50)

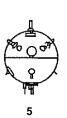


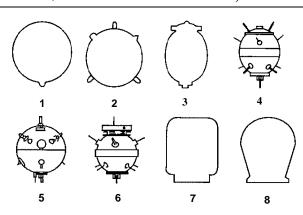


### SEA MINES ANCHORED (measurements $\pm \emptyset$ between 60cm and 1m50)









## **BEACH MINES** (measurements ± between 50cm and 1m50)

